
### UPDATES ON PLANNING & OTHER STATE AGENCY INITIATIVES







- 2022 Land Preservation, Parks, and Recreation Plan
- 2020 Census Updates
- Statewide Land Use Map
- Generalized Zoning
- Housing Element Models & Guidelines










## 2022 LAND PRESERVATION, PARKS AND RECREATION PLAN (LPPRP) UPDATE

- Draft LPPRP guidelines have been developed.
- County feedback has been received on the draft LPPRP guidelines.
- DNR and MDP are providing 1-2 check-ins each month with the LPPRP leads to answer questions, discuss obstacles, share each county's progress, provide ideas to assist each other.

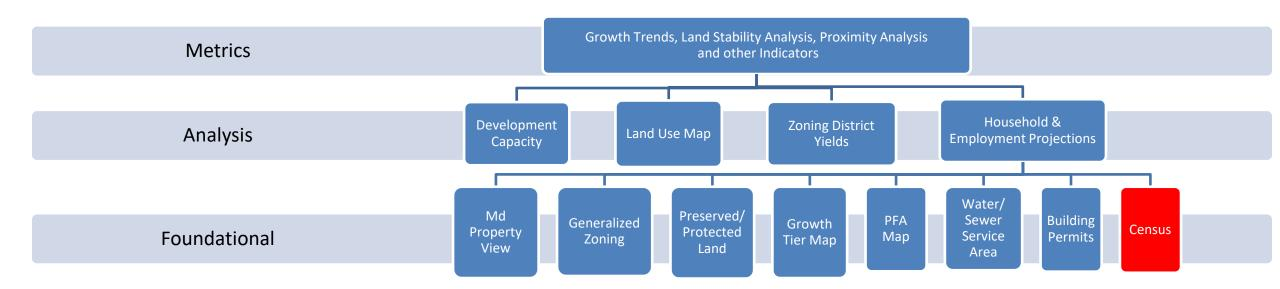


# 2020 LAND PRESERVATION, PARKS AND RECREATION PLAN (LPPRP) UPDATE

- DNR and MDP have provided two GIS trainings specific to the new Bay Program data standard for land preservation.
- MDP developed a GIS tool to facilitate moving local land preservation datasets into the Bay Program standard.
- Remainder of 2021 we will continue to offer 1-2 check-ins each month, LPPRP guidelines will be finalized.











- Redistricting Data Release Schedule
  - Mid-to-late August summary redistricting file in legacy format
  - By Sep. 30<sup>th</sup> P.L 94-171 redistricting data for all states
    - Four weeks from the data release, the data will be posted on the redistricting website, this time is needed to address the law that requires prison population be counted at the last know residence of the prisoner
  - Information will be posted on the redistricting website





#### Public Use Microdata Areas (PUMAs)

- Each PUMA must have a minimum population of 100,000 through out the decade
- September 2021 Official program announcement
- Fall 2021 Census Bureau conducts training
- Establishing plan to facilitate work with interested data users





#### Urban Areas for 2020 Census

- Updated criteria
  - Defining urban clusters using the same criteria as urbanized areas
  - Minimum threshold of 10,000 persons or 4,000 housing units
  - Reduced distance of jumps from 2.5 miles to 1.5 miles
  - 385 HU's per square mile, etc.
- Working with MPO's to provide mapping assistance
- Comments due before May 20, 2021
- State Data Center preparing comments with statewide perspective
- Encourage MPO's to submit comments

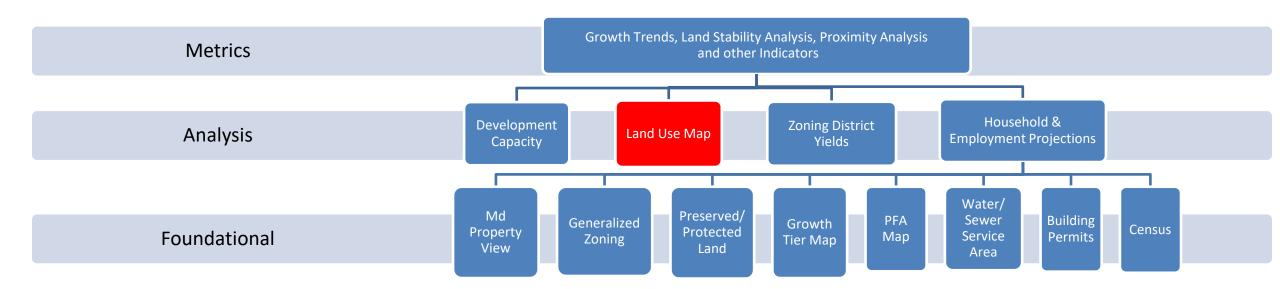




#### Metropolitan Statistical Areas (MSAs)

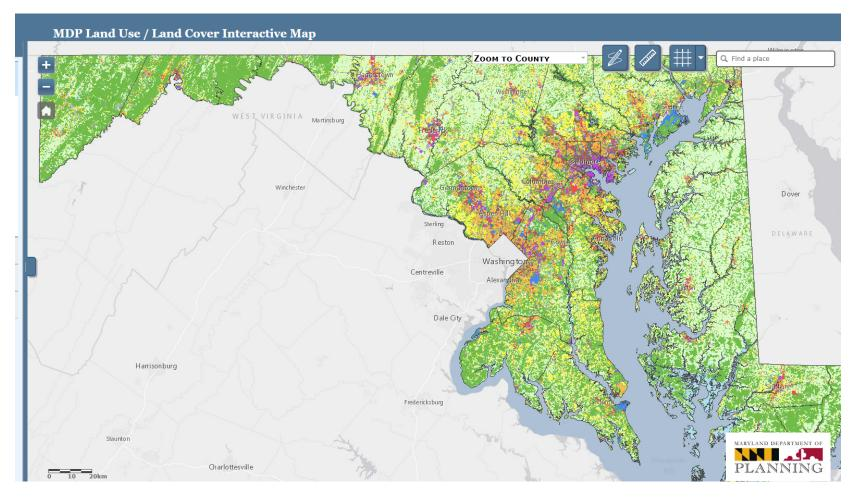
- Updated criteria
  - Minimum required urban area population to qualify as MSA 100,000
- Proposed changes might impact three of the state's MSAs
  - California-Lexington Park
  - Cumberland-MD-WV
  - Salisbury-MD-DE
- Potential impact on federal funding
- Loss of data (FHFA, BLS, BEA, etc.)
- State Data Center prepared and submitted comments







#### STATEWIDE LAND USE MAP UPDATE

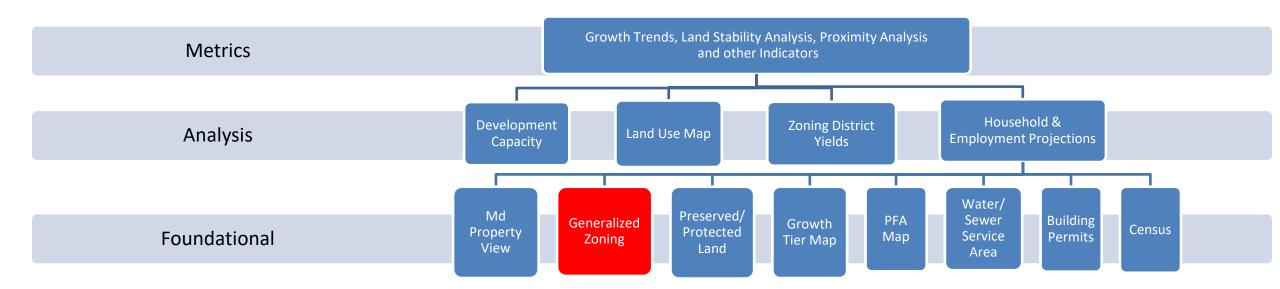




https://planning.maryland.gov/Pages/OurWork/Land-Use/2020-land-use-map-update.aspx

#### STATEWIDE LAND USE MAP UPDATE

- Methodology Updates
  - Focus on developed land uses
  - Incorporate local data where possible
  - Incorporate roadway network
- Next Steps
  - Finalize modeling (Spring 2021)
  - Incorporate 1-meter resolution land cover data from the Chesapeake Conservancy in (June 2021)
  - Initiate reviews with local jurisdictions (rolling basis beginning summer 2021)
- For more information, please contact Deborah Sward at deborah.sward@maryland.gov

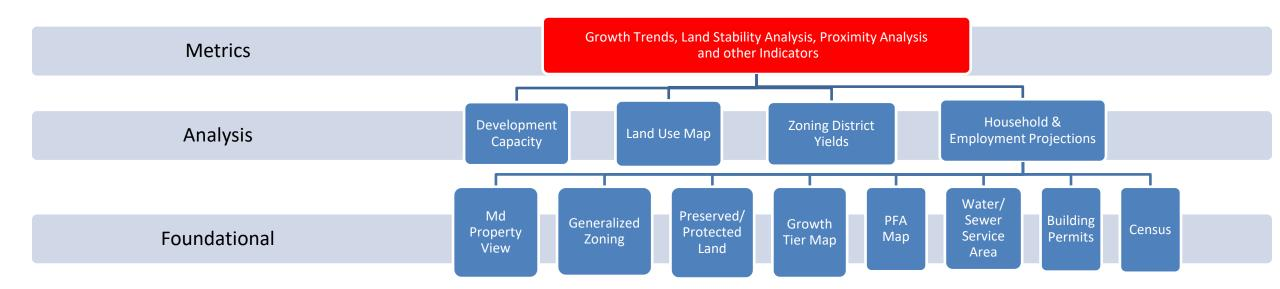




#### GENERALIZED ZONING UPDATES

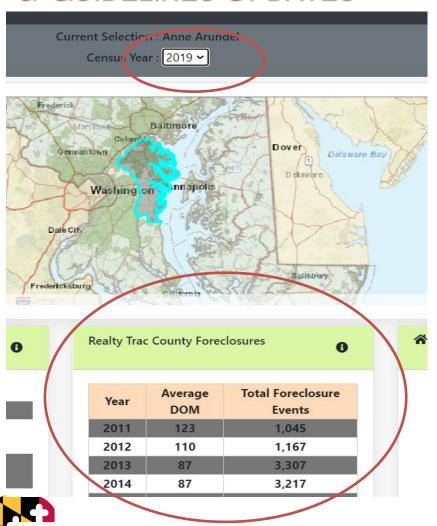
- Wrapping up the project
  - Mid-May the final tables out for review to be returned
  - QA/QC of final data in late-May and possibly into June
- Final product to be available early summer
  - Existing online applications like Finder Online and others
  - Available for download
- Regular updates to start in spring 2022







### HOUSING ELEMENT MODELS & GUIDELINES UPDATES



- Completed Dashboard Updates
  - Added 2015-19 ACS data. Users can select between this and 2014-18 data and the charts and reports will change accordingly
  - Days on Market and Foreclosure data by county
  - Foreclosure hotspots layer
- Under Construction
  - New 2021 AMI
  - Compare Function
- Other Updates
  - Best Practice Write Ups
  - HB 90

#### **CONTACTS**

Andrew Mengel

Stewardship & Planning Administrator, DNR

Ph: 443-569-2827

Email: <u>Andrew.Mengel@Maryland.gov</u>

**Deborah Sward** 

Assist. Manager, Geospatial Data & Analysis

Ph: 410-767-4964

Email: <u>Deborah.Sward@Maryland.gov</u>

Joe Griffiths, AICP

Manager, Local Assistance and Training

Ph: 410-767-4553

Email: <u>Joseph.Griffiths@Maryland.gov</u>

Alfred Sundara, AICP

Manager, Projections and State Data Center

Ph: 410-767-4002

Email: Alfred.Sundara@Maryland.gov

**Shelly Aprill** 

Planner, Geospatial & Data Analysis

Ph: 410-767-4474

Email: Shelly.Aprill@Maryland.gov

Chuck Boyd, AICP

Director, Planning Coordination

Ph: 410-767-1401

Email: Chuck.Boyd@Maryland.gov

