

## Compatible Use Website & Handbook Development Update

Presented to: Planning Directors' Roundtable

September 30, 2021

## An Overview of Compatible Use & Encroachment

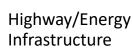
#### **Compatible Use**

Different uses of land or other resources which are harmonious and can exist together in the same area, so that one does not inhibit or adversely affect another. (from <u>Oxford Reference</u>) Airports

bwiairpo

Wikimedia Com

APG Army Alliance



**Military Installations** 



Luxury houses against the fence line at Camp Bullis on the northern outskirts of San Antonio, Texas. Photo: Bob Daemmrich/Texas Tribune <u>Military Bases Battle Encroachment of Cities</u>

#### **Encroachment**

- Action that does or is likely to inhibit or impede current/future military activities.
- Deliberate military activity that is or is likely to be incompatible with the use of a community's resources.



## Poll Question #2

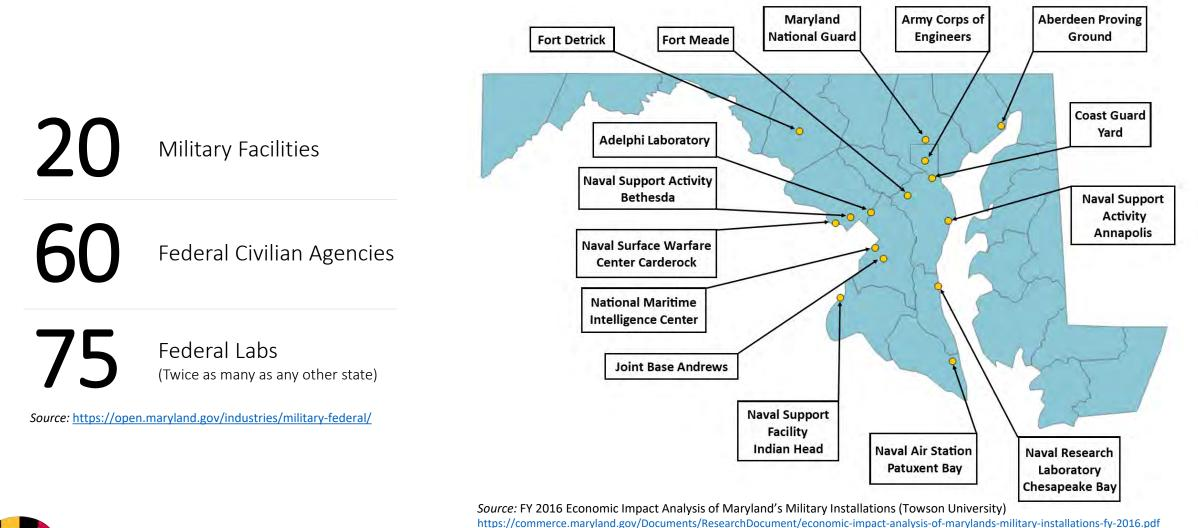


Source: Mission Sustainment Webinar, REPI https://bah16f18.adobeconnect.com/pkwwy16lygbb/





## Maryland's Military Installations



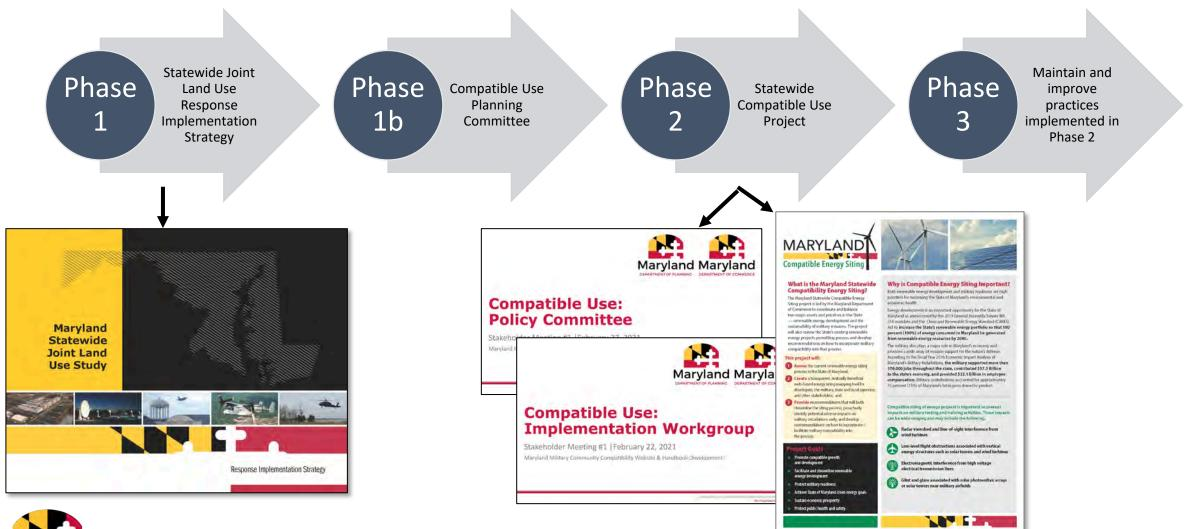


Compatible Use Website & Handbook Development 4 Planning.Maryland.gov



# Poll Question #3

## Maryland's Compatible Use Plan





## Compatible Use Website & Handbook


Land use technical assistance and guidance for local planners on compatible use issues

#### Purpose

- Illustrate economic impact of the military in MD and build community engagement.
- Provide communities with tools and resources to ensure compatible use.
- Resources will guide and facilitate the implementation of recommendations from the <u>2019 Statewide Joint Land Use Response</u> <u>Implementation Strategy (SJRIS).</u>

#### **Resource Examples**

- Best practices for communication & coordination
- Compatible Use Study guidance
- Sample model local ordinance language
- Compatibility mapping review tool



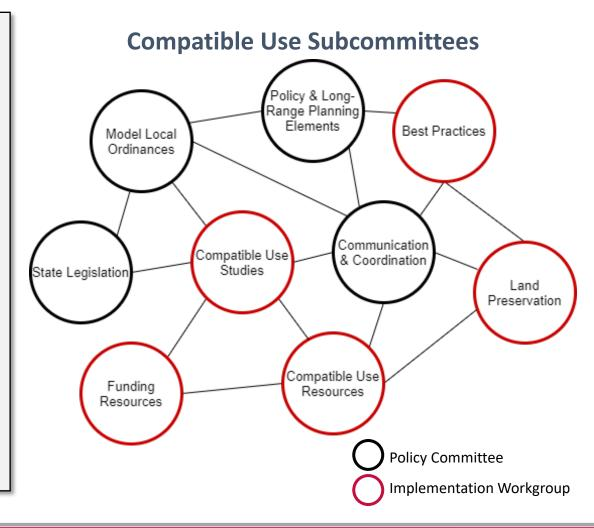


## Project Methodology

- Regular stakeholder meetings
- Collection of existing resources from both in and out of state best practices, contacts, etc.
- Gain understanding of what types of resources would be most beneficial to MD's military communities.
- Visit the project website here.

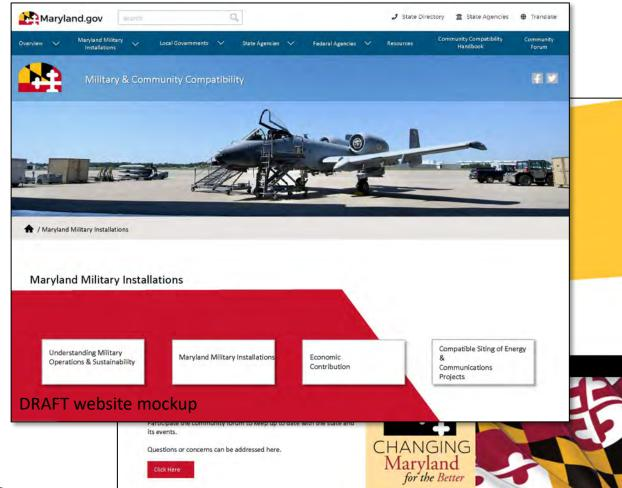
#### What we have heard:







## In Progress/Upcoming Activities



- Draft website development underway.
- Preparation for public outreach.
  - Outreach will help support additional content creation and address gaps in information collected thus far.
  - Outreach methodology
- Key individuals to include:\*
  - Military installations & alliances
  - Real estate industry
  - Minority groups
  - Economic development offices
- Survey development

\*Key individuals to include organizations/installations who are not currently engaged in stakeholder groups.



## Looking Ahead


Timeframe	Activity	Main RFP Task Number
Late Winter/Early Spring 2021	<ul> <li>Project Kickoff</li> <li>Subcommittee formation</li> <li>Stakeholder meetings</li> </ul>	Task 2/3: Compatible Use Website and Handbook
Spring/Summer 2021	<ul> <li>Bi-monthly stakeholder meetings to continue resource gathering</li> <li>Draft website development/opportunities for feedback</li> </ul>	Task 2/3: Compatible Use Website and Handbook
Fall 2021	<ul><li>Stakeholder meetings (as needed)</li><li>Begin public outreach</li></ul>	Task 1: Community Engagement
Winter 2021	<ul> <li>Finalize public outreach</li> <li>Report back to stakeholders and gain additional input</li> <li>Continue website development</li> </ul>	Task 1: Community Engagement
Late Winter/Early Spring 2022	<ul><li>Develop a maintenance plan that the state will take over</li><li>Continue to refine website and handbook</li></ul>	Task 4: Sustainability Plan
Late Spring/Early Summer 2022	Present website to stakeholders for final comments	Task 5: Website Demonstration and Final Report




### Input & Feedback

# What, if any, actions have you or your jurisdiction taken to support compatible use? *Please add in the questions*.






Source: Governor's Office of Planning & Research



Source: Washington State Department of Commerce



## Poll Question #4

## **Poll Question #5**









Planning.Maryland.gov

Contact: Sarah Diehl <u>sarah.diehl@maryland.gov</u>

**Project Website:** 

https://commerce.maryland.gov/compatibleuse