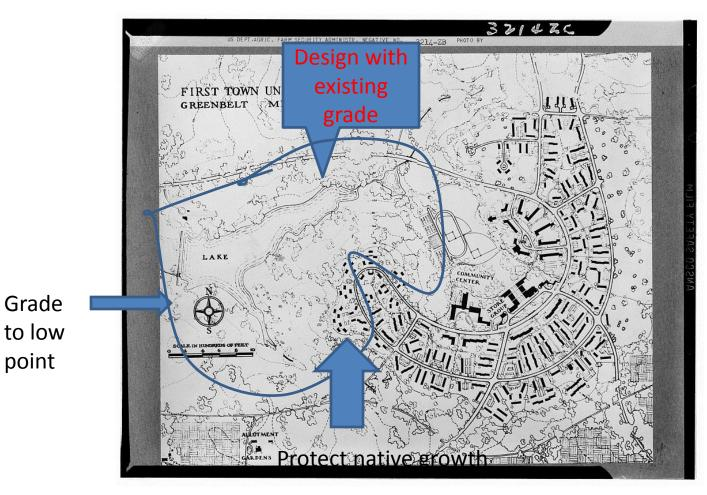
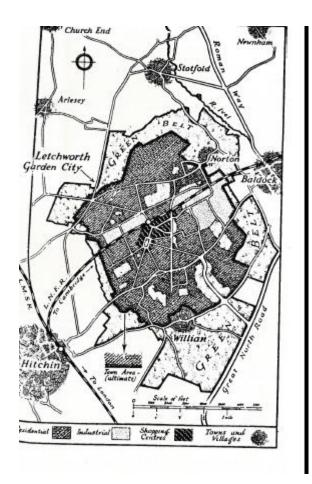


## Sustainable Greenbelt – after 75 years



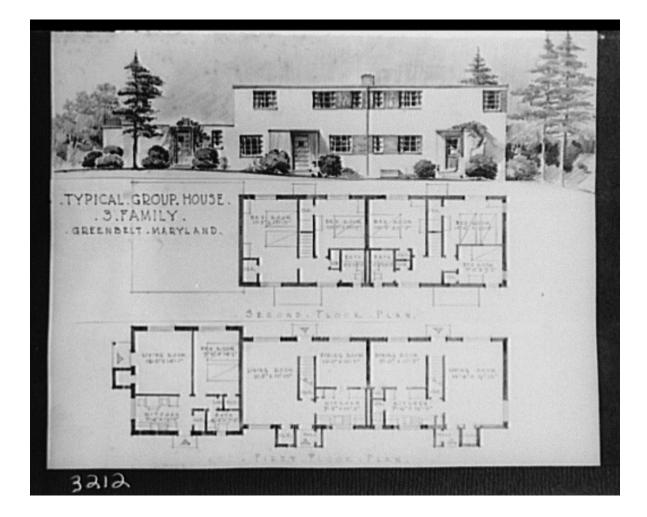
## Letchworth, England (green belt)



## Radburn, NJ (neighborhood unit)


























7790-2-13









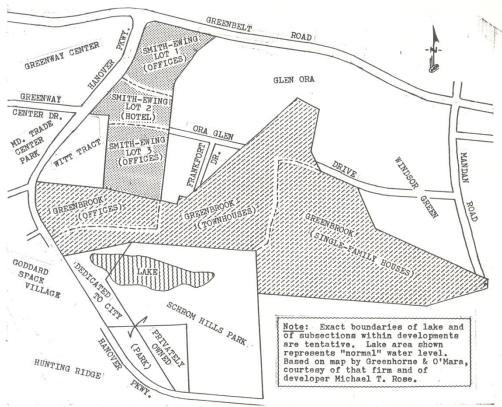












This map shows preliminary plats of subdivision for two major tracts in East Greenbelt \* approved by the Prince Georges Planning Board — Smith-Ewing and Greenbrook. Also shown are a parcel to be dedicated to the city by the Greenbrook developer, and a combination lake/stormwater management facility to be built by WSSC. Most of the lake will be in Schrom Hills Park, which the city will soon acquire.

- map prepared by Bill Rowland

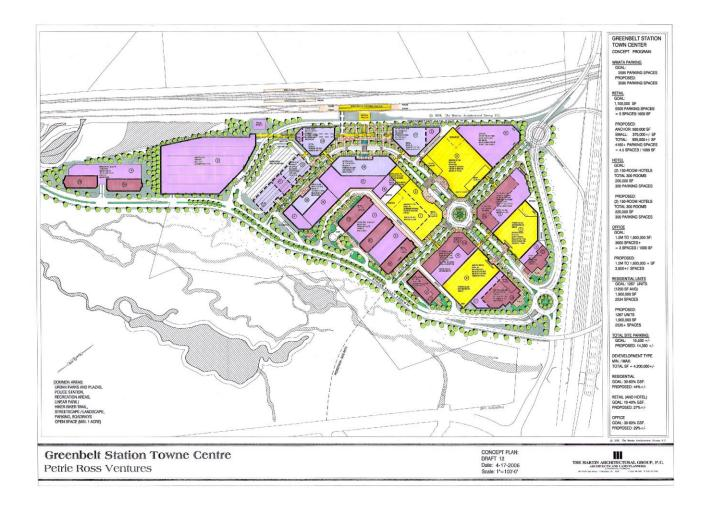


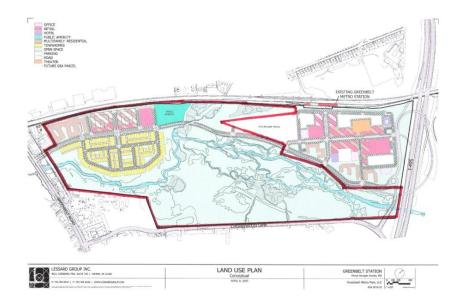


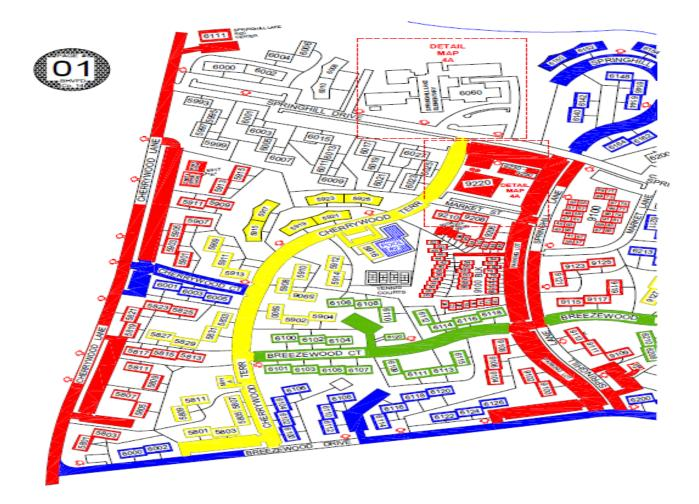












## 75 years later ...

